

# **FEMA**

# **Daily Operations Briefing**

Monday, August 29, 2016

8:30 a.m. EDT

## Significant Activity - August 28-29



Significant Events: None

#### **Tropical Activity:**

- Atlantic Hurricane Gaston; Tropical Depression Eight, Tropical Depression Nine
- Eastern Pacific Hurricane Lester; Disturbance 1 Low (10%)
- Central Pacific Tropical Storm Madeline
- Western Pacific No significant activity threatening U.S. interests

#### Significant Weather:

- Isolated, severe thunderstorms Upper Mississippi Valley to upper Great Lakes
- Flash flooding NM, CO, TX, OK, LA, FL, WI, MI
- Rain and thunderstorms Southwest, Rockies, Central and Southern Plains, Upper Mississippi Valley, Ohio Valley, Southeast
- Red Flag Warnings OR & CA
- Critical Fire Weather None
- Space weather No space weather storms in the last 24 hours; Minor (G-1 level) storms predicted in the next 24 hours


#### Earthquake Activity: No significant activity

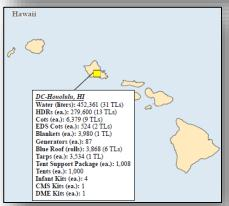
#### **Declaration Activity:**

- Major Disaster Declaration (FEMA-4278-DR) approved for Kentucky
- FMAG (FEMA-5152-FM) approved for Suncrest Fire, Washington

### Central Pacific – Hurricane Madeline







#### Situation:

- Located 755 miles E of Hilo, Hawaii
- Moving WNW near 10 mph
- Movement expected to become more westerly today and tomorrow
- Maximum sustained winds 85 mph; with higher gusts
- Expected to strengthen slightly today before beginning to weaken Tuesday
- Hurricane-Force Winds extend outward up to 17 miles
- Tropical-Storm-Force Winds extend outward up to 90 miles

#### Potential Impacts:


- No coastal Watches and Warnings in effect
- Heavy rain, flooding/coastal flooding, storm surge & strong winds possible


#### Response:

- Region IX IMAT-1 deploying to Hawaii supported by Bothell MERS personnel
- ISB personnel deploying to Distribution Center (DC), Hawaii
- NWC & FEMA Region IX continue to monitor

### Tropical Outlook - Eastern Pacific







#### Hurricane Lester CAT-3 (Advisory #19 as of 5:00 a.m. EDT)

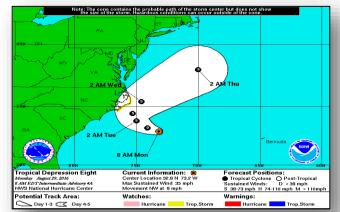
- Located 1,205 miles WSW of S tip of Baja California, Mexico
- Moving W at 15 mph; maximum sustained winds 115 mph
- General motion expected to continue next couple of days
- Little change in strength expected today; slow weakening expected to begin by Tuesday
- Hurricane-Force Winds extend outward up to 25 miles
- Tropical-Storm-Force Winds extend outward up to 105 miles
- No coastal Watches and Warnings in effect

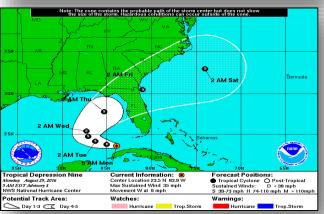
#### Disturbance 1 (as of 8:00 a.m. EDT)

- Cloudiness & disorganized showers located several hundred miles SSW of Baja California peninsula; showing signs of development
- Development, If any, expected to be slow as it moves W or WNW during the next few days
- Formation chance through 48 hours: Low (10%)
- Formation chance through 5 days: Low (30%)

### Tropical Outlook - Atlantic







#### <u>Tropical Depression EIGHT</u> (Advisory #4A as of 5:00 a.m. EDT)

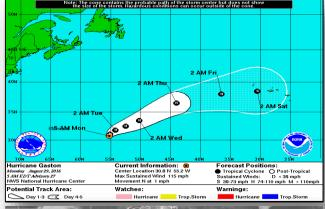
- Located 210 miles SE of Cape Hatteras, NC; moving NW at 9 mph
- A turn NW & decrease in forward speed expected later today
- Maximum sustained winds are near 35 mph; with higher gusts
- Slow strengthening forecast next 48 hours; expected to become a Tropical Storm by tonight
- Tropical Storm Watch in effect for the coast of NC from Cape Lookout to Oregon Inlet
- Rainfall of 1-3 inches with isolated max amounts of 5 inches expected over far eastern NC; including the Outer Banks

#### Tropical Depression NINE (Advisory #3, as of 5:00 a.m. EDT)

- Located 155 miles WSW of Key West FL; moving W at 9 mph
- A turn WNW expected today; followed by a slow NW motion Tuesday
- Maximum sustained winds near 35 mph, with higher gusts
- Some strengthening forecast during the next 48 hours; could become a tropical storm later today or tonight
- Rainfall of 3-5 inches over southern FL peninsula & FL Keys; isolated max amounts of 6 inches possible over coastal southern FL and FL Keys; may cause Flooding and Flash Flooding
- No coastal Watches and Warnings in effect

### Tropical Outlook - Atlantic







#### Hurricane Gaston CAT-3 (Advisory #27 as of 5:00 a.m. EDT)

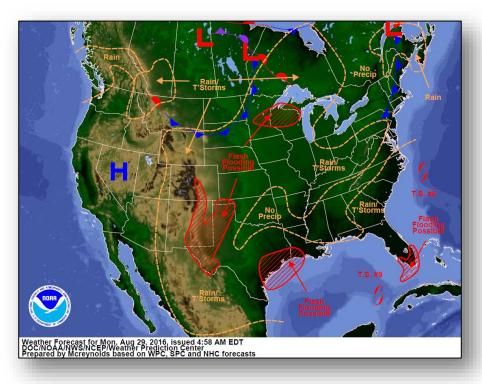
- Located 575 miles E of Bermuda; currently drifting N
- A turn N and faster forward speed expected later today or tonight
- · Maximum sustained winds 115 mph; with higher gusts
- Additional slow weakening forecast during the next 48 hours
- Hurricane-Force Winds extend outward up to 35 miles
- Tropical-Storm-Force Winds extend outward up to 140 miles
- No threat to U.S. territories

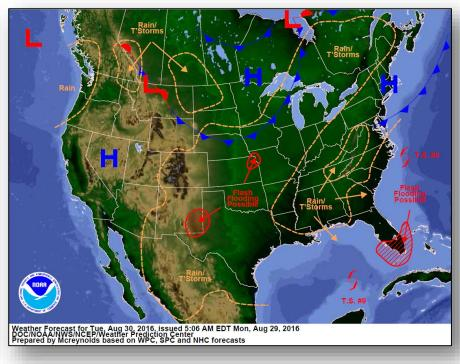
#### Disturbance 1 (as of 8:00 a.m. EDT)

- Weak area of Low Pressure located offshore of the central coast of TX
- Producing disorganized Showers & Thunderstorms over NW Gulf of MX
- Development expected to be slow next several days as it moves SW
- Formation chance through 48 hours: Low (10%)
- Formation chance through 5 days: Low (10%)

### National Weather Forecast



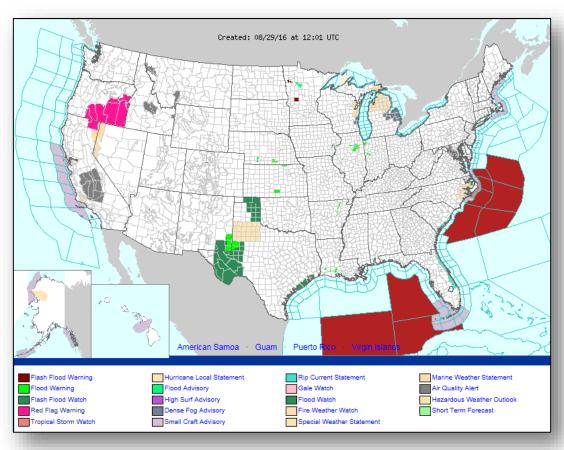




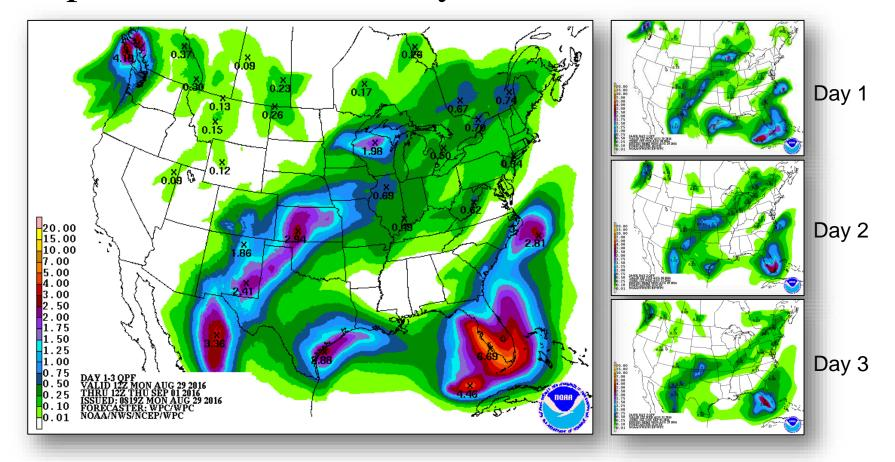
Today Tomorrow

# Active Watches & Warnings

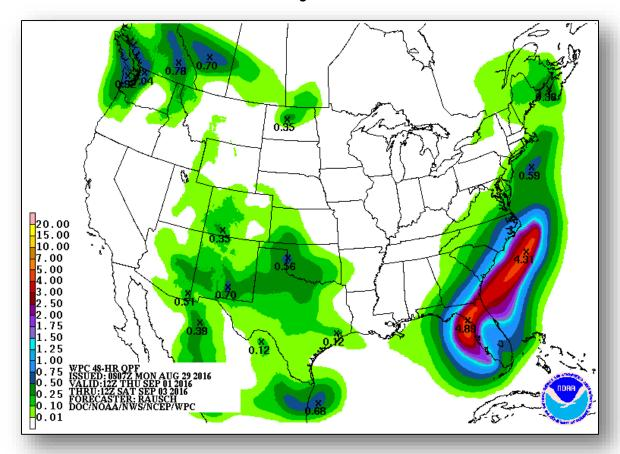




### Precipitation Forecast - Days 1-3

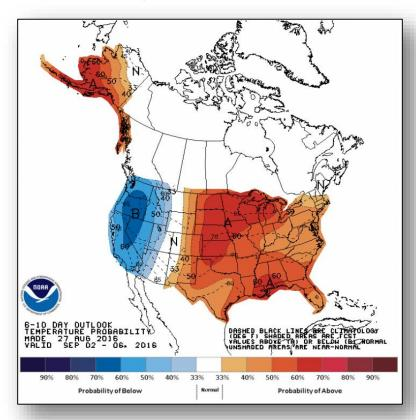


### Precipitation Forecast - Days 4-5

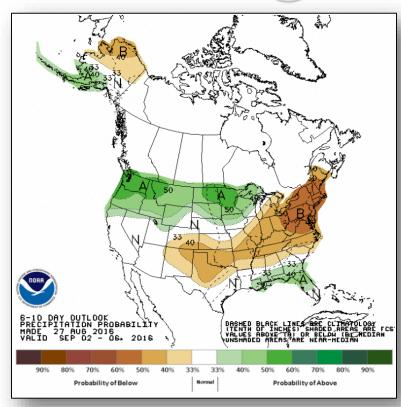


# 6 - 10 Day Outlooks





6 - 10 Day Temperature Probability




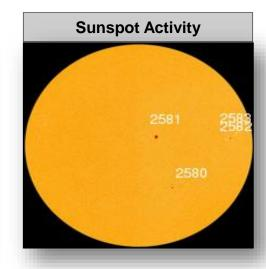
6 - 10 Day Precipitation Probability

# Space Weather



	Past 24 Hours	Current	Next 24 Hours
Space Weather Activity	None	None	Minor
Geomagnetic Storms	None	None	G1
Solar Radiation Storms	None	None	None
Radio Blackouts	None	None	None





# Wildfire Summary



Fire Name (County)	FMAG #	Acres burned	% Contained	Evacuations (Residents)	Structures Threatened	Structures Damaged / Destroyed	Fatalities / Injuries						
	California (1)												
Cedar Fire (Kern & Tulare Counties)	FEMA-5150-FM-CA	29,040 (+200)	45% (+15)	Mandatory	1,381 (1,294 homes)	0 / 6 homes	0 / 4						
	Washington (1)												
Suncrest Fire (Chelan County)	FEMA-5152-FM-WA	400	0%	Mandatory / Voluntary	175 homes	0/0	0/0						

## Suncrest Fire - Washington



Fire Name (County)	FMAG #	Acres burned	% Contained	Evacuations (Residents)	Structures Threatened	Structures Damaged / Destroyed	Fatalities / Injuries
Suncrest (Chelan County)	FEMA-5152-FM-WA	400	0%	Mandatory / Voluntary	175 homes	0/0	0/0

- FMAG request approved August 28, 2016
- Fire started August 27, 2016 burning on state and private land
- Threatening 175 primary residences; Verizon communications tower; AMTRAK/BNSF rails
- FEMA Region X RWC remains at Watch / Steady State (24/7)



### Disaster Requests & Declarations



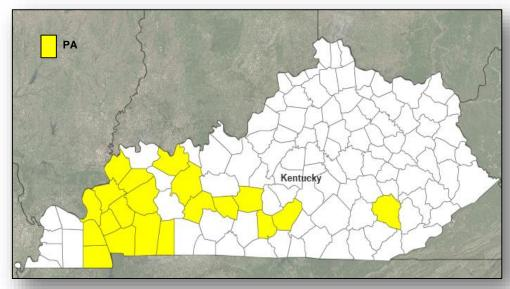
Declaration Requests in Process	Requests APPROVED (since last report)	Requests DENIED (since last report)	
1	Date Requested	1	0
MD – DR Severe Storms and Flooding	August 12, 2016		
KY – DR Severe Storms, Tornadoes, Flooding, Landslides, and Mudslides	August 19, 2016	FEMA-4278-DR-KY Approved Aug 26	

### Major Disaster Declaration Approved - KY

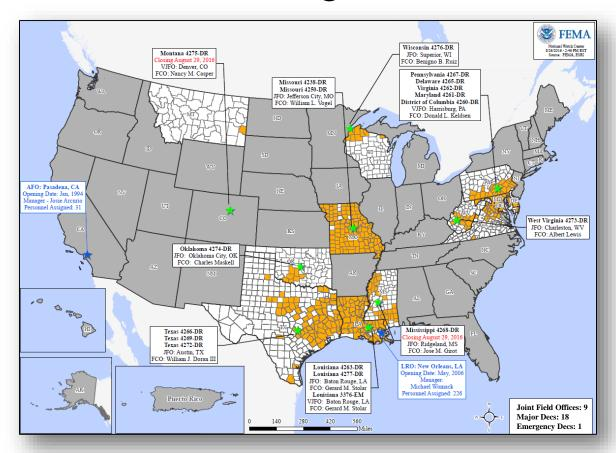


#### FEMA-4278-DR-KY

- On August 26, 2016 the President approved a Major Disaster Declaration for Severe Storms, Tornadoes, Flooding, Landslides, and Mudslides that occurred July 2-9, 2016
- · Provides Public Assistance for 20 counties
- Hazard Mitigation for the entire Commonwealth
- Federal Coordinating Officer is Warren J. Riley



## Open Field Offices as of August 28, 2016



### FEMA Readiness - Deployable Teams & Assets



Resource	Status	Total		MC lable	Partially Available	Not Available	Detailed, Deployed, Activated	Comments	Rating Criterion
FCO		36	8	22%	0	2	26		OFDC Readiness: FCO Green Yellow Red Type 1 3+ 2 1
FDRC		10	1	10%	0	3	6		Type 2 4+ 3 2 Type 3 4+ 3 2 FDRC 3 2 1
US&R		28	27	96%	1	0	0	NJ-TF1: Partially Mission Capable	Green = Available / FMC Yellow = Available / PMC Red = Out-of-Service Blue = Assigned / Deployed
National IMAT		3	2	66%	0	0	1	East 2 deployed to LA (DR-4277) East 1 & West deployed Aug 28-Sep 2 to AL (Exercise)	Green: 3 available Yellow: 1-2 available Red: 0 avail (Individual N-IMAT red if 50% of Section Chiefs and / or Team Leader is unavailable for deployment.)
Regional IMAT		13	5	38%	1	1	6	Region VI Team 1 reconstituting Region III reconstituting  Deployed: Region II to LA (DR-4277) Region V to WI (DR-4276) Region VI Team 2 to LA (DR-4277) Region VIII to LA (DR-4277) Region IX Team-1 deployed to Hawaii Region X to LA (DR-4277)	Green: >6 teams available Yellow: 4 - 6 teams available Red: < 4 teams available  R-IMAT also red if TL Ops / Log Chief is unavailable & has no qualified replacement
MERS		18	15	83%	0	0	3	Assets are supporting: PR (Zika UCG) LA (DR-4277) HI (Madeline)	Green = >66% available     Yellow = 33% to 66% available     Red = <33% available

### FEMA Readiness - National & Regional Teams



Resource	Status	Total	FMC Available		ntal		Partially Available	Not Available	Status	Comments	Rating Criteria
NWC		5	5	100%	0	0	Not Activated				
NRCC		2	2	100%	0	0	Not Activated				
HLT		1	1	100%	0	0	Activated		• Green = FMC • Yellow = PMC		
DEST							Not Activated		• Red = NMC		
RRCCs		10	9	90%	0	0	Activated	Region VI RRCC activated to Level III (day shift only)			
RWCs/MOCs		10	10	100%	0	0	Not Activated				



FEMA's mission is to support our citizens and first responders to ensure that as a nation we work together to build, sustain, and improve our capability to prepare for, protect against, respond to, recover from, and mitigate all hazards.