

FEMA

Daily Operations Briefing

Wednesday, September 28, 2016

8:30 a.m. EDT

Significant Activity - Sept 27 - 28



Significant Events: lowa Flooding

Tropical Activity:

- Atlantic Disturbance 1 (Invest 97L) High (90%); Disturbance 2 Low (10%)
- Eastern Pacific Hurricane Ulika; Tropical Storm Roslyn; Disturbance 1 Low (near 0%)
- Central Pacific No tropical cyclones expected through early Friday morning
- Western Pacific Tropical Depression Chaba

Significant Weather:

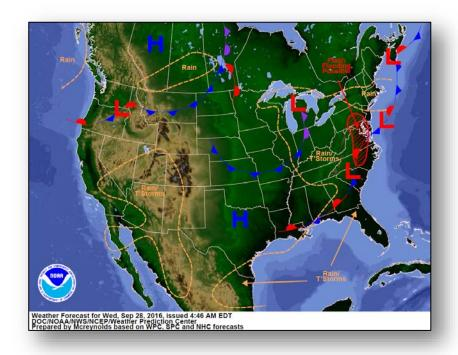
- Flash flooding possible Mid-Atlantic
- Rain and thunderstorms Central Great Basin/Central Rockies to Southwest/Southern Rockies; Southeast to Great Lakes and Mid-Atlantic
- Elevated Fire Weather None
- Red Flag Warnings None
- Space Weather Moderate space weather with G2 geomagnetic storms observed past 24 hours; moderate space weather with G2 geomagnetic storms predicted next 24 hours

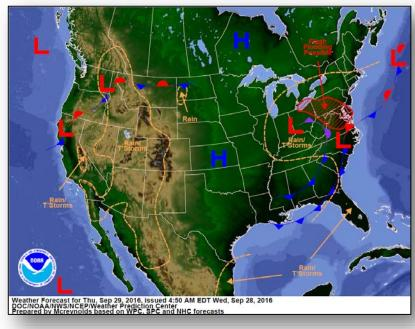
Earthquake Activity: No significant activity

Declaration Activity: None

National Weather Forecast



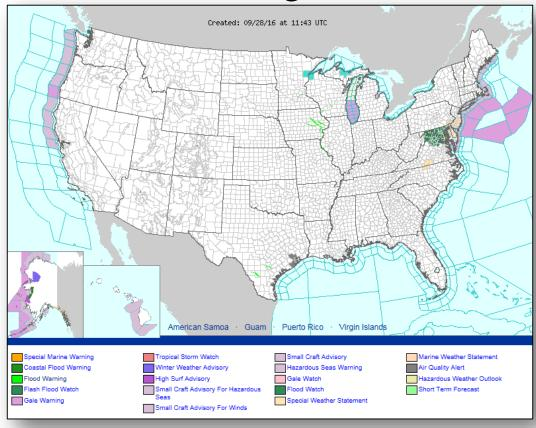




Today Tomorrow

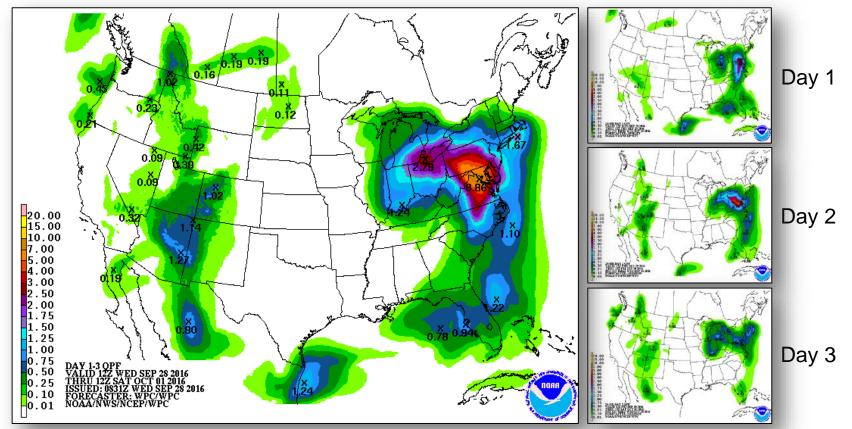
Active Watches and Warnings





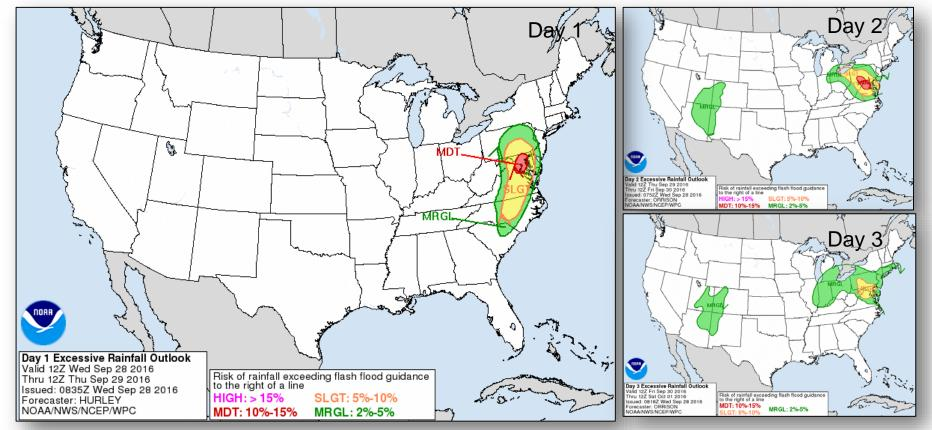
Precipitation Forecast - Days 1-3





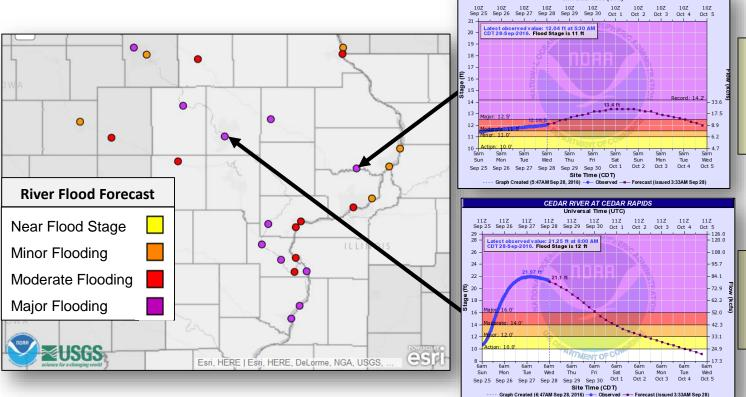
Flash Flood Outlook - Days 1-3





Upper Midwest Flooding





Peak Crest: This Weekend

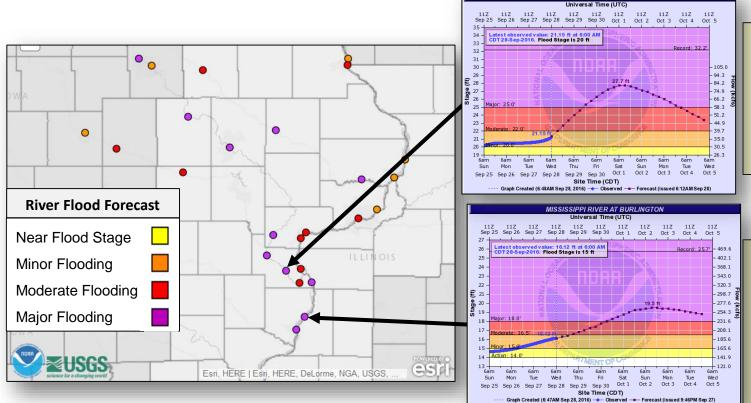
Impacts: Residences and businesses may be affected between Wheatland and Calamus

Crested near 22.0 feet

Impacts: Several bridges and roads closed; Levee system overtopped at 22.5'

Upper Midwest Flooding





Major Flooding by Late Thu; Crest this Weekend

IOWA RIVER AT WAPELLO

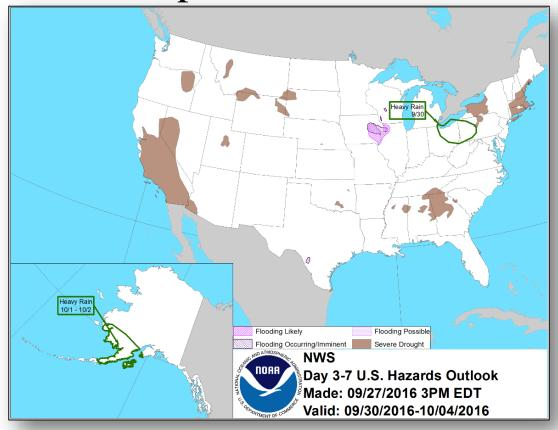
Impacts: Water reaches bottom of U.S. 61 bridge and nearby residences are flooded if no protective measures

Major Flooding by Friday; Crest Late Weekend

Impacts: Water affect roads along the river in Burlington, and low-lying buildings and homes in Montrose, IA and Niota, IL if no protective measures

Hazards Outlook - Sep 30 - Oct 4



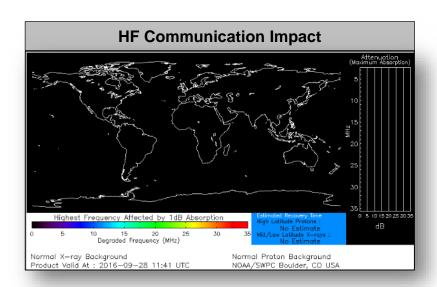


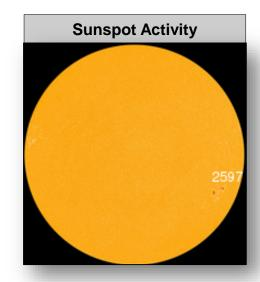
Space Weather



	Space Weather Activity	Geomagnetic Storms	Solar Radiation	Radio Blackouts
Past 24 Hours	Moderate	G2	None	None
Next 24 Hours	Moderate	G2	None	None

For further information on NOAA Space Weather Scales refer to http://www.swpc.noaa.gov/noaa-scales-explanation



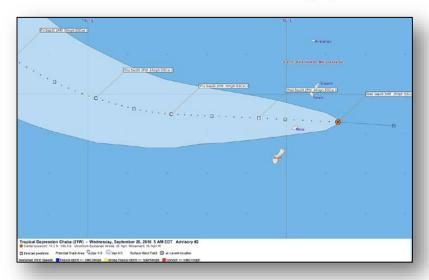


Tropical Outlook – Western Pacific



<u>Tropical Depression Chaba</u> (Advisory #2 as of 5:00 a.m. EDT)

- Located 75 miles east of Rota, 120 miles ENE of Guam
- Moving W at 16 mph
- Expected to pass near or over Rota this afternoon (EDT)
- Maximum sustained winds 35 mph
- Could become a tropical storm after it passes the Mariana Islands later today or tonight
- Tropical Storm Watch and Flood Watch in effect for Guam, Rota, Tinian and Saipan
- Rainfall amounts of 4-8 inches possible; heavier rainfall likely for Guam and Rota
- Minor coastal inundation possible along low-lying shores



Tropical Outlook - Atlantic

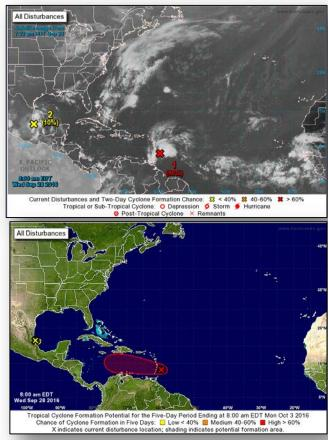
Disturbance 1 (Invest 97L) (as of 8:00 a.m. EDT)

- Located near Barbados
- Moving W to WNW at 15 mph
- Expected to pass over Lesser Antilles later today and over southeastern Caribbean Sea tonight and Thursday
- Conditions expected to be favorable for development
- Tropical depression or tropical storm likely to form later today
- Formation chance through 48 hours: High (90%)
- Formation chance through 5 days: High (90%)

Disturbance 2 (as of 8:00 a.m. EDT)

- · Located near Tampico, Mexico
- Forecast to move inland later today or tonight
- Significant development of this system not expected
- Formation chance through 48 hours: Low (10%)
- Formation chance through 5 days: Low (10%)





Tropical Outlook - Eastern Pacific

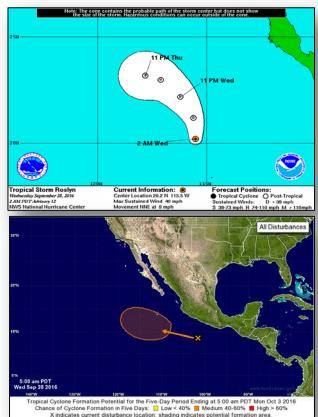


Tropical Storm Roslyn: (Advisory #12 as of 5:00 a.m. EDT)

- Located 405 miles WSW of southern tip of Baja California
- Moving NNE at 9 mph
- A turn N expected later today, followed by a turn NW on Thursday
- Maximum sustained winds 40 mph
- Weakening is forecast next 48 hours
- Expected to degenerate to a remnant low later today
- Tropical storm force winds extend 60 miles
- No coastal watches or warnings in effect

Disturbance 1 (as of 8:00 a.m. EDT)

- Located a few hundred miles SSW of Acapulco, Mexico
- Moving WNW and then W away from coast of Mexico
- Some gradual development possible through early next week
- Formation chance through 48 hours: Low (near 0%)
- Formation chance through 5 days: Medium (40%)




Tropical Outlook - Eastern Pacific



Hurricane Ulika (Advisory #8 as of 5:00 a.m. EDT)

- Located 1,135 miles ESE of Hilo, Hawaii
- Moving NNE at 7 mph
- A turn N expected later today followed by a turn NW on Thursday
- Maximum sustained winds 75 mph
- Some additional strengthening possible today
- Weakening is forecast to begin tonight
- Expected to become a tropical storm again on Thursday
- Hurricane force winds extend 10 miles; tropical storm force winds extend 45 miles
- No coastal watches or warnings in effect



Joint Preliminary Damage Assessments



Region	State /	Event	IA/PA	Number of Counties		Start – End	
	Location	275110		Requested	Complete	Start Erra	
D. /	Florida	Severe Storms and Flooding (TS Hermine)	IA	12	12	9/6 – 9/15	
IV		August 30, 2016 – Ongoing		33	26	9/7 – TBD	
VII	lowa	Flooding September 21 – Ongoing	IA	9	0	9/29 – TBD	
VII	Kansas	Severe Storms and Flooding September 2-12, 2016	PA	11	0	9/28 - TBD	

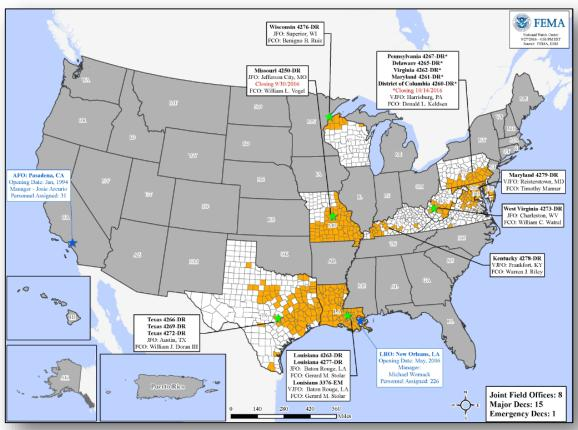
Disaster Requests & Declarations



Declaration Requests in Process	Requests APPROVED (since last report)	Requests DENIED (since last report)	
4	Date Requested	0	0
KS – DR (Appeal) Severe Storms, Tornadoes, Straight-line Winds, and Flooding	August 31, 2016		
IA – DR Severe Storms, Straight-line Winds, and Flooding	September 19, 2016		
FL – DR Hurricane Hermine	September 20, 2016		
Navajo Nation – DR Severe Storms and Flooding	September 21, 2016		

Open Field Offices as of September 27





Readiness – Deployable Teams and Assets



Resource	Status	Total		MC lable	Partially Available	Not Available	Detailed, Deployed, Activated	Comments	Rating Criterion
FCO		35	6	17%	0	0	29		OFDC Readiness: FCO Green Yellow Red Type 1 3+ 2 1
FDRC		10	1	10%	0	3	6		Type 2 4+ 3 2 Type 3 4+ 3 2 FDRC 3 2 1
US&R		28	27	96%	1	0	0	NJ-TF1: Partially Mission Capable	Green = Available / FMC Yellow = Available / PMC Red = Out-of-Service Blue = Assigned / Deployed
National IMAT		3	2	67%	0	0	1	East 2 to LA (DR-4277)	Green: 3 available Yellow: 1-2 available Red: 0 avail (Individual N-IMAT red if 50% of Section Chiefs and / or Team Leader is unavailable for deployment.)
Regional IMAT		13	9	69%	0	0	4	Deployed: Region II to LA (DR-4277) Region VI Team 2 to LA (DR-4277) Region VIII to LA (DR-4277) Region X to LA (DR-4277)	Green: >6 teams available Yellow: 4 - 6 teams available Red: < 4 teams available R-IMAT also red if TL Ops / Log Chief is unavailable & has no qualified replacement
MERS		18	17	94%	0	0	1	Assets are supporting: PR (Zika UCG)	• Green = >66% available • Yellow = 33% to 66% available • Red = <33% available

Readiness – National and Regional Teams



Resource	Status	Total	FMC Available		Partially Available	Status Comments		Comments	Rating Criteria
NWC		5	5		0	0	Not Activated		
NRCC		2	2	100%	0	0	Not Activated		
HLT		1	1	100%	0	0	Activated		Green = FMCYellow = PMCRed = NMC
RRCCs		10	10	100%	0	0	Not Activated		
RWCs/MOCs		10	10	100%	0	0	Activated	Region VII at Enhanced Watch (day shift) for Iowa flooding	



FEMA's mission is to support our citizens and first responders to ensure that as a nation we work together to build, sustain, and improve our capability to prepare for, protect against, respond to, recover from, and mitigate all hazards.