

FEMA

Daily Operations Briefing

Tuesday, September 27, 2016

8:30 a.m. EDT

Significant Activity - Sept 26 - 27



Significant Events: Iowa Flooding

Tropical Activity:

- Atlantic Disturbance 1/Invest 97L High (90%); Disturbance 2 Low (10%)
- Eastern Pacific Tropical Storm Roslyn
- Central Pacific Tropical Storm Ulika
- Western Pacific Invest 98W Medium

Significant Weather:

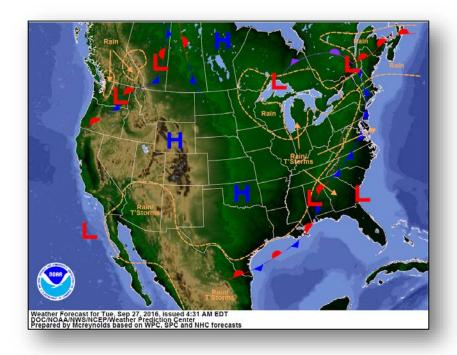
- Rain and thunderstorms Southwest, Gulf Coast, Southeast to New England
- Rain Upper Mississippi Valley to Great Lakes and Northeast
- Elevated Fire Weather southern CA
- Red Flag Warnings none
- Space Weather Minor space weather with G1 geomagnetic storms observed past 24 hours; minor space weather with G1 geomagnetic storms predicted next 24 hours

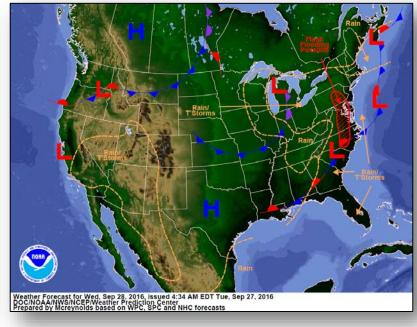
Earthquake Activity: No significant activity

Declaration Activity: None

National Weather Forecast



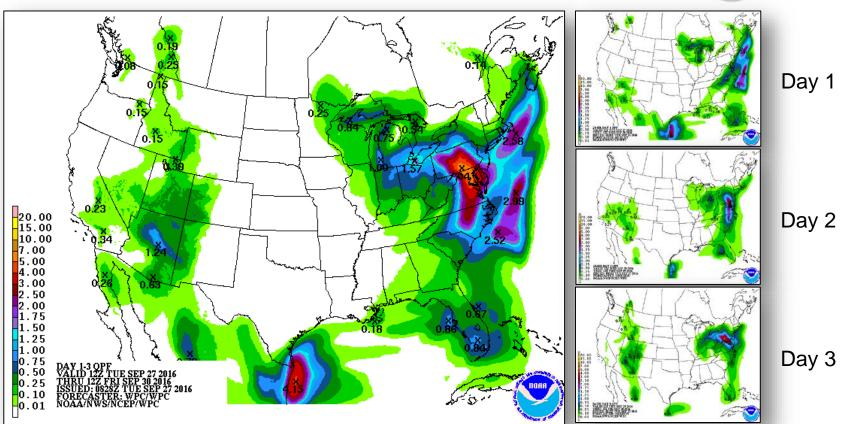




Today Tomorrow

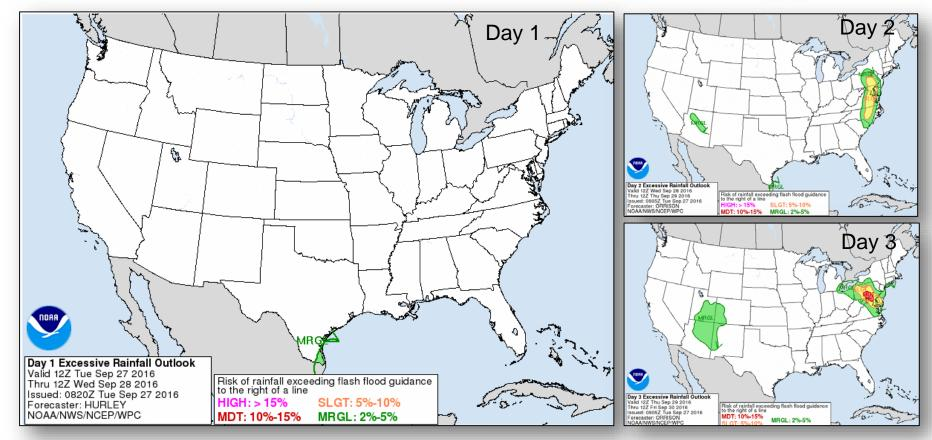
Precipitation Forecast - Days 1-3





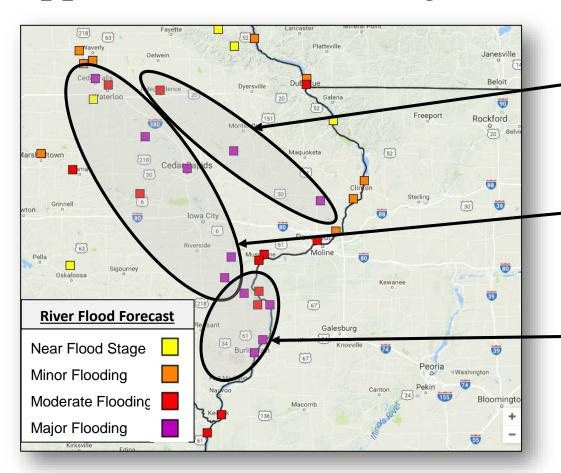
Flash Flood Outlook - Days 1-3





Upper Midwest Flooding





- Wapsipinicon River:

Independence (Past Crest) to DeWitt, IA (Crest Late Week)

Cedar and Iowa Rivers:

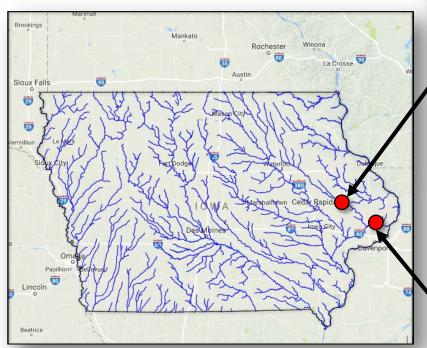
Cedar Falls (Past Crest) to Oakville, IA (Crest by Weekend)

Mississippi River:

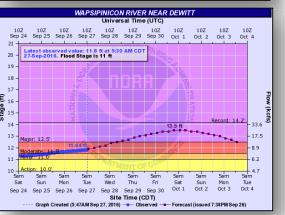
Keithsburg, IL to near Keokuk, IA (Crest by Weekend or Early Next Week)

Wapsipinicon River









Peak Forecast Crest: 24' by Wednesday

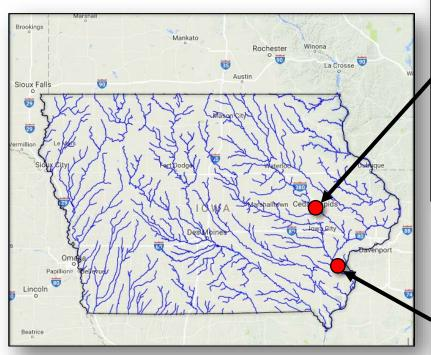
Impacts: Bridges and secondary roads are closed

Peak Forecast Crest: 13.5' by late week

Impacts: Water affects residences and businesses along the river between Wheatland and Calamus if no protective measures


Cedar and Iowa Rivers







IOWA RIVER AT WAPELLO



Peak Forecast Crest: 23' by Tuesday

Impacts: Several bridges and roads closed; Levee system overtopped at 22.5'; Voluntary evacuations and curfew in place for impacted areas (~1.500 structures)

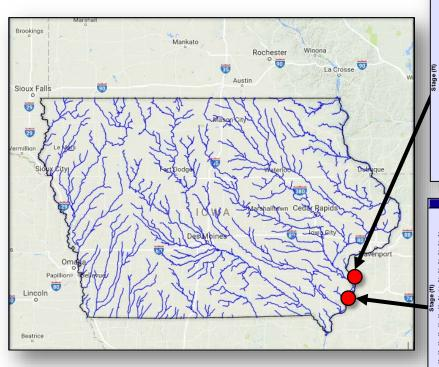
Peak Forecast Crest: 27.9'

by this weekend

Impacts: Water reaches bottom of U.S. 61 bridge and nearby residences are flooded if no protective measures

Mississippi River









Above Major Flooding by Late Week

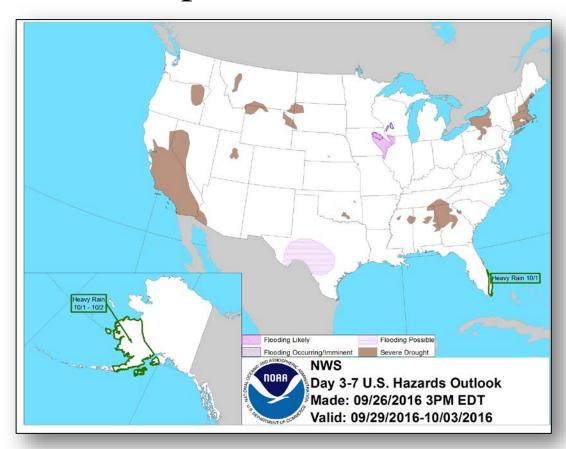
Impacts: Water affects city blocks and homes along the river in Keithsburg, IL and Oquawka, IL if no protective measures

Above Major Flooding by Late Week

Impacts: Water affect roads along the river in Burlington, and low-lying buildings and homes in Montrose, IA and Niota, IL if no protective measures

Hazards Outlook - Sep 29- Oct 3



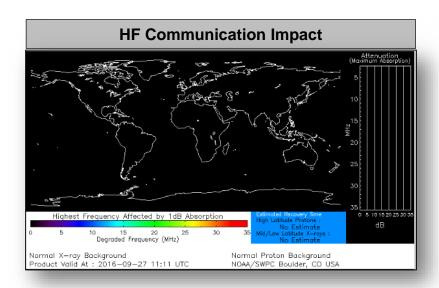


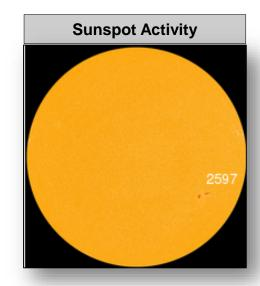
Space Weather



	Space Weather Activity	Geomagnetic Storms	Solar Radiation	Radio Blackouts	
Past 24 Hours	Minor	G1	None	None	
Next 24 Hours	Minor	G1	None	None	

For further information on NOAA Space Weather Scales refer to http://www.swpc.noaa.gov/noaa-scales-explanation



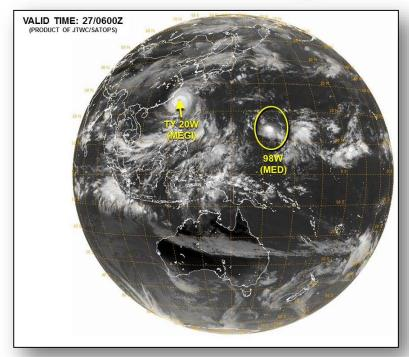


Tropical Outlook – Western Pacific



Invest 98W (as of 2:00 a.m. EDT)

- Located 575 miles E of Anderson AB, Guam
- Moving west towards Guam next 2-3 days
- Maximum sustained winds 17-23 mph
- Formation chance through 24 hours: Medium



Tropical Outlook - Atlantic

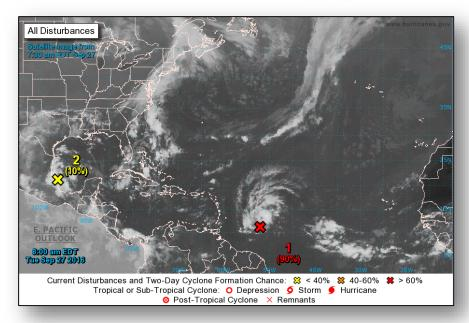


Disturbance 1 (Invest 97L) (as of 8:00 a.m. EDT)

- Located 475 miles ESE of Barbados
- Moving W to WNW at 15-20 mph
- Tropical depression or tropical storm could form later today or tonight
- Air Force Reserve reconnaissance aircraft scheduled to investigate this afternoon
- Formation chance through 48 hours: High (90%)
- Formation chance through 5 days: High (90%)

Disturbance 2 (as of 8:00 a.m. EDT)

- Located over southwestern Gulf of Mexico
- Drifting west
- Conditions not expected to be conducive for significant development before it moves inland over northeastern Mexico next day or so
- Formation chance through 48 hours: Low (10%)
- Formation chance through 5 days: Low (10%)

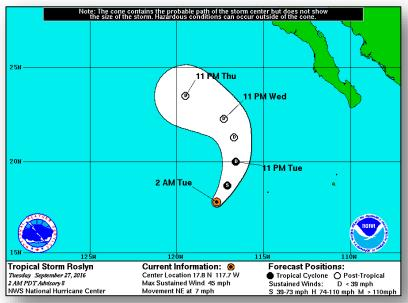


Tropical Outlook - Eastern Pacific



<u>Tropical Storm Roslyn</u>: (Advisory #8 as of 5:00 a.m. EDT)

- Located 615 miles WSW of southern tip of Baja California
- Moving NE at 7 mph
- This motion expected to continue today with a turn N early Wednesday, followed by a turn NNW Wednesday night
- Maximum sustained winds 45 mph
- Additional weakening is forecast next 48 hours
- Forecast to become a tropical depression tonight and a remnant low on Wednesday
- Tropical storm force winds extend 140 miles
- No coastal watches or warnings in effect




Tropical Outlook - Central Pacific



Tropical Storm Ulika (Advisory #4 as of 5:00 a.m. EDT)

- Located 1,105 miles ESE of Hilo, Hawaii
- Moving N at 3 mph
- A turn NE is expected today or Wednesday
- Maximum sustained winds 40 mph
- Some increase in intensity expected next couple of days
- Tropical storm force winds extend 45 miles
- No coastal watches or warnings



Joint Preliminary Damage Assessments



Region	State /	Event	IA/PA	Number of	Start – End		
rtogion	Location	275110	17 (17)	Requested	Complete		
15.7	IV Florida	Severe Storms and Flooding (TS Hermine) August 30, 2016 – Ongoing		12	12	9/6 – 9/15	
IV				33	26	9/7 – TBD	
VII	lowa	Flooding September 21 – Ongoing	IA	9	0	9/29 – TBD	
IX	Hawaii	Flash Flooding and Mudslides Week of September 11, 2016	PA	1	1	9/20 – 9/23	

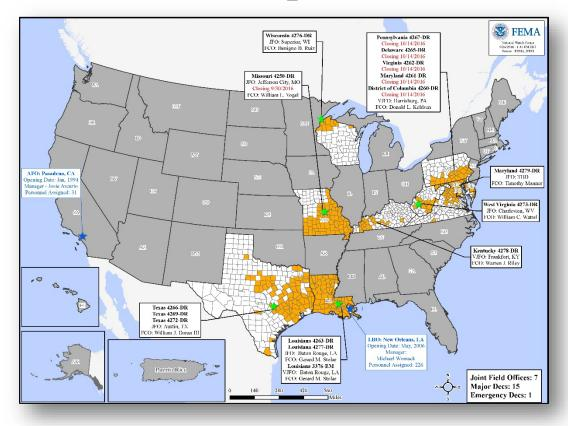
Disaster Requests & Declarations



Declaration Requests in Process	Requests APPROVED (since last report)	Requests DENIED (since last report)	
4	Date Requested	0	0
KS – DR (Appeal) Severe Storms, Tornadoes, Straight-line Winds, and Flooding	August 31, 2016		
IA – DR Severe Storms, Straight-line Winds, and Flooding	September 19, 2016		
FL – DR Hurricane Hermine	September 20, 2016		
Navajo Nation – DR Severe Storms and Flooding	September 21, 2016		

Open Field Offices as of September 26





Readiness – Deployable Teams and Assets



Resource	Status	Total	FMC Available		Deployed		Comments	Rating Criterion		
FCO		35	6	17%	0	0	29		OFDC Readiness: FCO Green Yellow Red Type 1 3+ 2 1	
FDRC		10	1	10%	0	3	6		Type 2 4+ 3 2 Type 3 4+ 3 2 FDRC 3 2 1	
US&R		28	27	96%	1	0	0	NJ-TF1: Partially Mission Capable	Green = Available / FMC Yellow = Available / PMC Red = Out-of-Service Blue = Assigned / Deployed	
National IMAT		3	2	67%	0	0	1	East 2 to LA (DR-4277)	Green: 3 available Yellow: 1-2 available Red: 0 avail (Individual N-IMAT red if 50% of Section Chiefs and / or Team Leader is unavailable for deployment.)	
Regional IMAT		13	9	69%	0	0	4	Deployed: Region II to LA (DR-4277) Region VI Team 2 to LA (DR-4277) Region VIII to LA (DR-4277) Region X to LA (DR-4277)	Green: >6 teams available Yellow: 4 - 6 teams available Red: < 4 teams available Red: < 4 teams available R-IMAT also red if TL Ops / Log Chief is unavailable & has no qualified replacement	
MERS		18	17	94%	0	0	1	Assets are supporting: PR (Zika UCG) • Green = >66% available • Yellow = 33% to 66% ava • Red = <33% available		

MERS Availability Summary



Legend	> 66%	: 66% & > 33%	
	Personnel Availabilty	Equipment Availability	% Deployed
Bothell MERS	79%	100%	15%
Denton MERS	47%	69%	45%
Denver MERS	94%	87%	0%
Frederick MERS	95%	100%	0%
Maynard MERS	78%	100%	0%
Thomasville MERS	94%	100%	2%
Thomasville MERS	94%	100%	2%

Readiness – National and Regional Teams

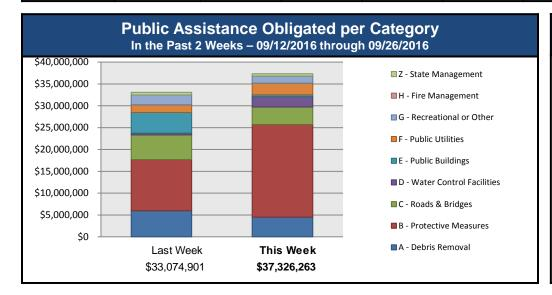


Resource	Status	Total	I FMC Available		Partially Not Status Available Available		Status	Comments	Rating Criteria
NWC		5	5		0	0	Not Activated		
NRCC		2	2	100%	0	0	Not Activated		
HLT		1	1	100%	0	0	Activated		Green = FMCYellow = PMCRed = NMC
RRCCs		10	10	100%	0	0	Not Activated		
RWCs/MOCs		10	10	100%	0	0	Activated	Region VII at Enhanced Watch (day shift) for Iowa flooding	

Public Assistance Grant Program



		PA Project Worksheets Obligated in past week, as of 09/26/16 at 1500 EDT									
	Emergency Work Permanent Work										
PA Category	A - Debris Removal	B - Protective Measures	C - Roads & Bridges	D - Water Control Facilities	E - Public Buildings	F - Public Utilities	G - Recreational or Other	H - Fire Management	Z - State Management	Total	
Number Of PWs Obligated	33	83	67	5	11	14	12	0	4	229	
Federal Share Obligated	\$4,498,839	\$21,209,901	\$4,005,864	\$2,364,619	\$473,330	\$2,607,334	\$1,622,009	\$0	\$544,366	\$37,326,263	

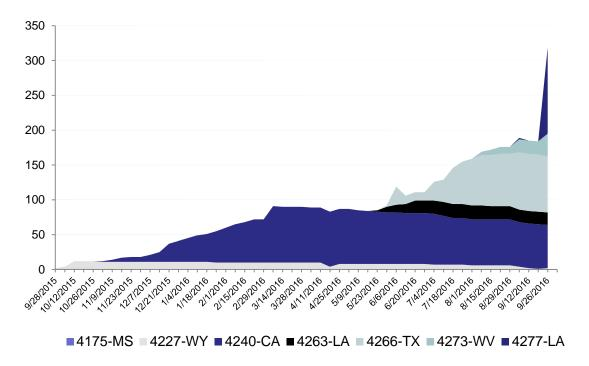


PA Highlights

None at this time.

Direct Housing

Total Households in FEMA Direct Housing per State
Past Year per Week, 9/28/2015 – 9/26/2016, There are currently 319 Households
Occupying 319 Temporary Units





DR	IA Declaration Date	Program End Date	Current # of Households in Direct Housing (Weekly Change)
4227-WY	7/7/2015	1/7/2017	2(-4)
4240-CA	9/22/2015	3/22/2017	62(-4)
4263-LA	3/13/2016	9/13/2017	18(-2)
4266-TX	3/19/2016	9/19/2017	80(+7)
4273-WV	6/25/2016	12/25/2017	33(+25)
4277-LA	8/14/2016	2/14/2018	124(+122)



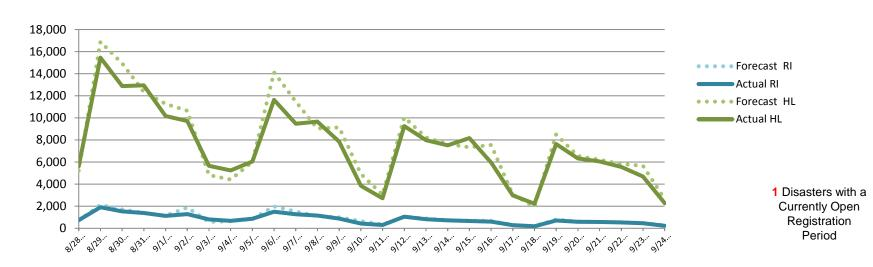
States with Currently Occupied Units

NPSC Activity



NPSC Call Activity in the Past Week 9/18/2016 through 9/24/2016									
Call Type	Projected Calls	Actual Calls	Average Speed of Answer	Maximum Delay Time					
Registration Intake:	3,442	3,225 :13		15:46					
Helpline:	37,295	34,128	:32	12:33					
Combined:	40,737	37,353	:31	15:46					

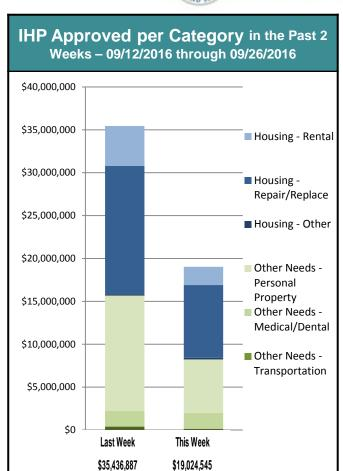
NPSC Call Forecasting and Actual Calls Over the Past 4 Weeks 08/21/2016 through 09/17/2016



Individual Assistance Activity



	Individuals	and Households	s Program Activity As	Of: 9/26/16			
		In Pa	st 7 Days	Cumulative			
		Applicants Approved	Amount Approved	Applicants Approved	Amount Approved		
	4277-LA De	clared 08-14-2	016 End Of Reg	Period 10-13-2	2016		
	Housing Assistance	2,007	\$10,126,189.15	69,574	\$547,370,560.8 4		
Open	Other Needs Assistance	2,139	\$8,023,339.14	35,546	\$124,041,852.5 3		
Registration Period	Total IHP	\$18,1	49,528.29	\$671,412,413.37			
	Average IHP Award			8,	617		
	Total Max Grants			2,519			
	12 Declarations IHP Programn	Closed Registration					
Other IHP	Housing Assistance	174	\$667,302.84				
Active	Other Needs Assistance	83	\$207,713.48				
	Total IHP	\$875	5,016.32				
	Total IHP Approved in Past Week	\$10.0	24,544.61				





FEMA's mission is to support our citizens and first responders to ensure that as a nation we work together to build, sustain, and improve our capability to prepare for, protect against, respond to, recover from, and mitigate all hazards.