

# **FEMA**

# **Daily Operations Briefing**

Thursday, September 22, 2016

8:30 a.m. EDT

# Significant Activity - Sept 20 - 21



**Significant Events:** Island-wide power outage – Puerto Rico

#### **Tropical Activity:**

- Atlantic Tropical Depression Karl, Tropical Storm Lisa
- Eastern Pacific Disturbance 1- High (70%), Disturbance 2 Low (10%)
- Central Pacific Disturbance 2 in Eastern Pacific moving into Central Pacific
- Western Pacific Invest 96W High (no impact to US interests)

#### **Significant Weather:**

- Flash flooding possible Central Great Basin to Northern Intermountain and Northern/Central Rockies; Upper/Middle Mississippi valleys
- Severe thunderstorms Central Great Basin
- Rain and thunderstorms Northern Intermountain to Northeast, Southwest to Rockies and Plains; western Gulf Coast;
   Southeast to Mid-Atlantic
- Rain and snow Central Great Basin
- Red Flag Warnings CA & NV
- Critical/Elevated Fire Weather CA, NV, AZ & UT
- Space Weather No space weather observed past 24 hours; no space weather predicted next 24 hours

Earthquake Activity: No significant activity

### **Declaration Activity:**

• Major Disaster Declaration Request - FL

### Island-Wide Power Outage – Puerto Rico



#### **Current Situation**

- On September 21, a fire at the switchyard at the Aguirre Power Plant of the Puerto Rico Electrical Power Authority (PREPA) in the municipality of Salinas, caused an island-wide power generation plant shut-down as a safety precaution
- The fire is extinguished
- 131,000 customers have power restored
- Complete power restoration expected late this evening, followed by rolling power outages as repairs occur

#### **Impacts**

- 1.5 million customers were without power
- All critical facilities operating on back-up generators
- Airports, police station and water plants expected to receive first priority as power is restored
- Tren Urbano (Urban Train), the automated rapid transit system serving metropolitan area of San Juan, not in service
- Tele-communications and international airport at normal operations
- All schools closed today

#### Response

- PR EOC at Partial Activation (for Zika virus)
- Region II RWC and CAD are monitoring
- LNO deployed to PR EOC
- No requests for FEMA assistance



### Tropical Outlook - Atlantic

#### Tropical Depression Karl (Advisory #32 as of 5:00 a.m. EDT)

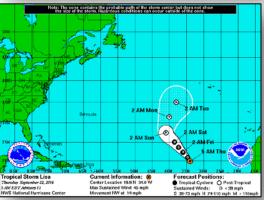
- Located 625 miles SSE of Bermuda
- Moving NW at 16 mph
- This motion expected to continue through today; a turn N expected tonight or Friday
- Maximum sustained winds 35 mph
- Some strengthening forecast next 48 hours
- No coastal watches or warnings in effect
- Not expected to affect any US or its territories

#### Tropical Storm Lisa (Advisory #11 as of 5:00 a.m. EDT)

- Located 710 miles WNW of Cabo Verde Islands
- Moving NW at 14 mph
- This motion expected to continue next 48 hours
- Maximum sustained winds 45 mph
- Weakening forecast next day or two
- Tropical storm force winds extend 125 miles
- No coastal watches or warnings in effect







# Tropical Outlook - Eastern Pacific

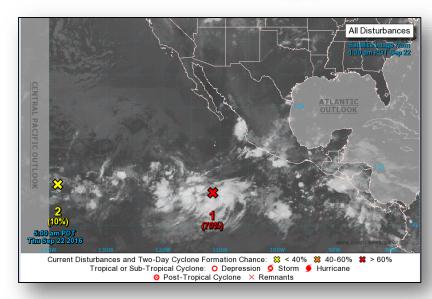


### Disturbance 1 (as of 8:00 a.m. EDT)

- Located 850 miles S of southern tip of Baja California Peninsula
- Moving NW, then N next several days
- Conditions appear favorable for tropical depression to form next couple of days
- Formation chance through 48 hours: High (70%)
- Formation chance through 5 days: High (90%)

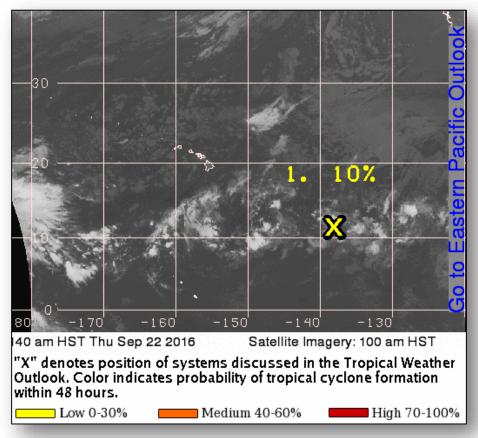
#### Disturbance 2 (as of 8:00 a.m. EDT)

- Located 1,200 miles ESE of Big Island of Hawaii
- Slowly moving W next few days
- Any development should be slow to occur
- Formation chance through 48 hours: Low (10%)
- Formation chance through 5 days: Low (20%)



### Tropical Outlook - Central Pacific



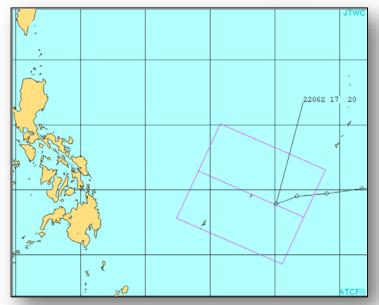


### Tropical Outlook – West Pacific



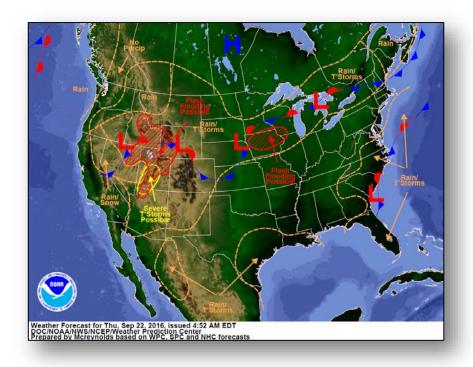
### Invest 96W (FINAL) (as of 5:00 a.m. EDT)

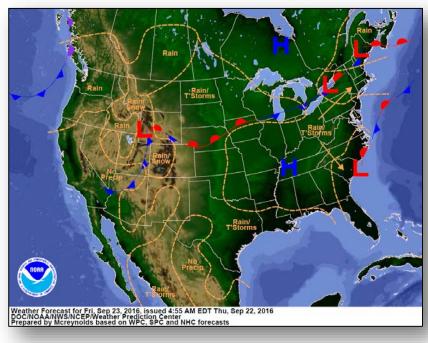
- 143 miles ESE of Yap (Commonwealth of Northern Mariana Islands)
- Moving NW, away from Guam
- Maximum sustained winds 22-25 mph
- Gradual intensification next 24-36 hours
- Formation chance through 24 hours: High
- Guam and CNMI EOCs remain at normal operations



### National Weather Forecast



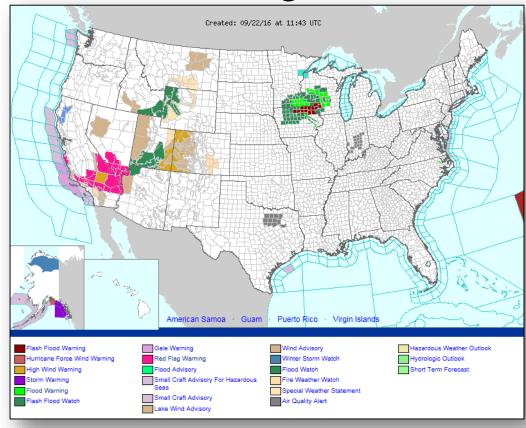




Today Tomorrow

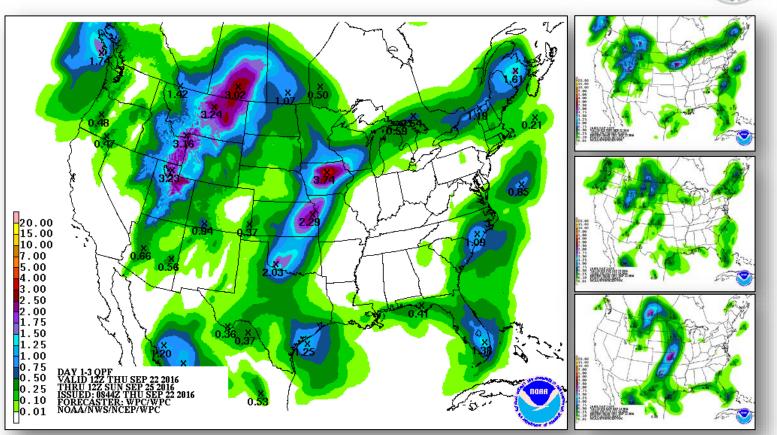
### Active Watches and Warnings





# Precipitation Forecast - Days 1-3



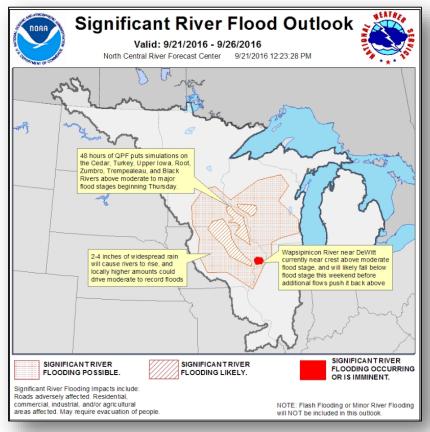


Day 1

Day 2

Day 3

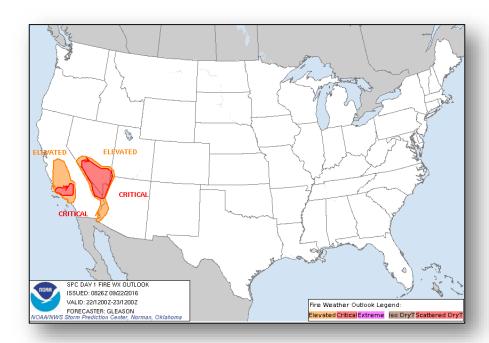
### Significant River Flood Outlook

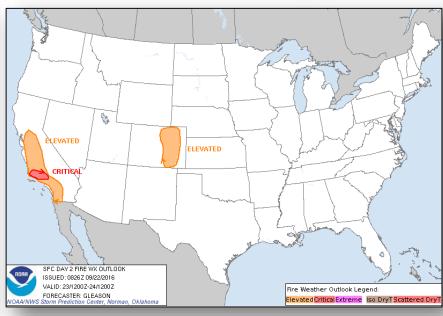




### Fire Weather Outlook



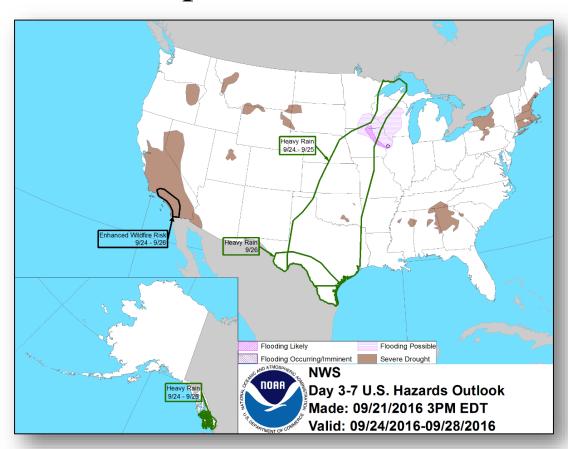




Day 1 Day 2

### Hazards Outlook - Sep 24-28

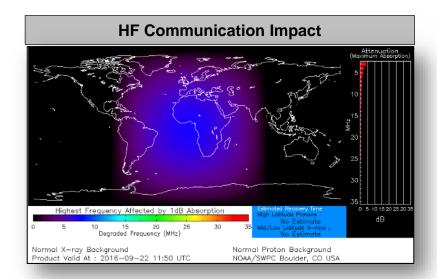





# Space Weather



	Past 24 Hours	Current	Next 24 Hours
Space Weather Activity	None	None	None
Geomagnetic Storms	None	None	None
Solar Radiation Storms	None	None	None
Radio Blackouts	None	None	None





# Joint Preliminary Damage Assessments



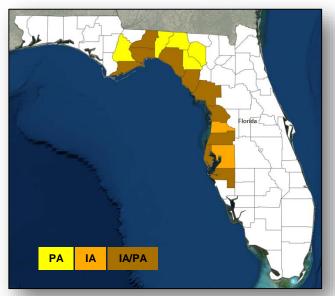
Region	State /	Event	IA/PA	Number of	Start – End	
rtogion	Location	276110		Requested	Complete	Start Ena
15.7	المستنطم	Severe Storms and Flooding (TS Hermine)		12	12	9/6 – 9/15
IV	IV Florida	August 30, 2016 – Ongoing	PA	33	22 (+3)	9/7 – TBD
IX	Hawaii	Flash Flooding and Mudslides Week of September 11, 2016	PA	1	0	9/20-TBD

### Major Disaster Declaration Request – FL



### **September 20, 2016**

- Request for Major Disaster Declaration for state of Florida
- For Hurricane Hermine during the period of August 31 to September 11, 2016
- Requesting:
  - Individual Assistance for 12 counties
  - Public Assistance for 15 counties
  - Hazard Mitigation statewide



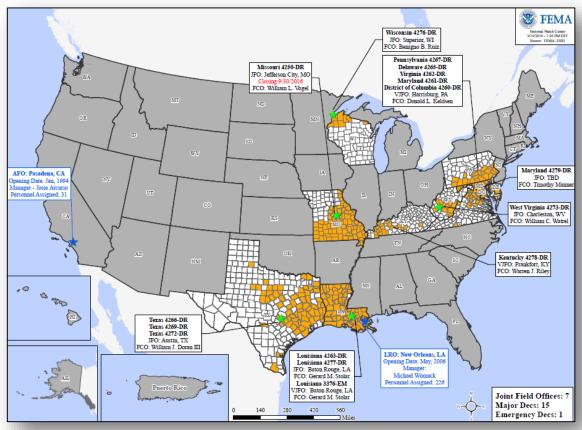
# Disaster Requests & Declarations



Declaration Requests in Process	Requests APPROVED (since last report)	Requests DENIED (since last report)	
3	Date Requested	0	0
KS – DR (Appeal) Severe Storms, Tornadoes, Straight-line Winds, and Flooding	August 31, 2016		
IA – DR Severe Storms, Straight-line Winds, and Flooding	September 19, 2016		
FL – DR Hurricane Hermine	September 20, 2016		

### Open Field Offices as of September 22, 2016





### Readiness – Deployable Teams and Assets



Resource	Status	Total	FMC Available		Partially Available	Not Available	Detailed, Deployed, Activated	Comments	Rating Criterion	
FCO		35	6	17%	0	0	29		OFDC Readiness:	
FDRC		10	1	10%	0	3	6			
US&R		28	27	96%	1	0	0	NJ-TF1: Partially Mission Capable	Green = Available / FMC     Yellow = Available / PMC     Red = Out-of-Service     Blue = Assigned / Deployed	
National IMAT		3	2	67%	0	0	1	East 2 to LA (DR-4277)	Green: 3 available     Yellow: 1-2 available     Red: 0 avail (Individual N-IMAT red if 50% of Section Chiefs and / or Team Leader is unavailable for deployment.)	
Regional IMAT		13	9	69%	0	0	4	Deployed: Region II to LA (DR-4277) Region VI Team 2 to LA (DR-4277) Region VIII to LA (DR-4277) Region X to LA (DR-4277)	Green: >6 teams available     Yellow: 4 - 6 teams available     Red: < 4 teams available      R-IMAT also red if TL Ops / Log Chief is unavailable & has no qualified replacement	
MERS		18	17	94%	0	0	1	Assets are supporting: PR (Zika UCG) LA (DR-4277)	Green = >66% available Yellow = 33% to 66% available Red = <33% available	

### Readiness – National and Regional Teams



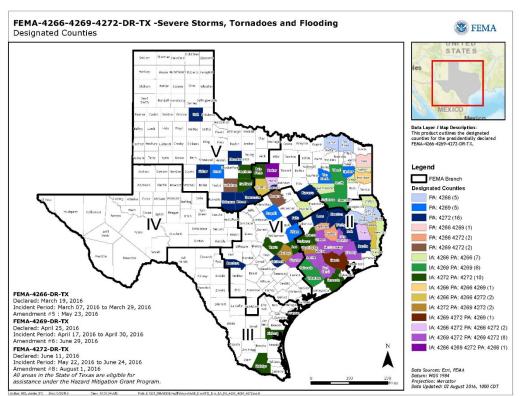
Resource	Status	LOTAL		Partially Available	Not Available	Status	Comments	Rating Criteria	
NWC		5	5	100%	0	0	Activated	Enhanced Watch (Day shift only) Sep 18-24 (UNGA)	
NRCC		2	2	100%	0	0	Not Activated		
HLT		1	1	100%	0	0	Activated		• Green = FMC • Yellow = PMC • Red = NMC
RRCCs		10	10	100%	0	0	Activated	Region II at Level III (Day shift only) Sep 18-24 (UNGA)	
RWCs/MOCs		10	10	100%	0	0	Not Activated		

### **COMMON OPERATING PICTURE**

FEMA-4266-DR-TX FEMA-4269-DR-TX FEMA-4272-DR-TX Declared: 03/19/16 Incident Period: 03/07-29/16
Declared: 04/25/16 Incident Period: 04/17-30/16
Declared: 06/11/16 Incident Period: 05/22-06/24/16

Day 188 Day 151 Day 104

FEMA-4266/4269/4272-DR-TX



#### Individual Assistance

- FEMA-4266-DR-TX IA: 13 Counties
- FEMA-4269-DR-TX IA: 16 Counties
- FEMA-4272-DR-TX IA: 24 Counties

#### **Public Assistance**

- FEMA-4266-DR-TX Cat A-B, 2 counties Cat. A-G: 19 counties (21)
- FEMA-4269-DR-TX Cat. A-G: 26 Counties (26)
- FEMA-4272-DR-TX Cat. B: 2 Counties Cat. A-G: 42 Counties (44)

#### **Objectives**

- 11 Conduct Kickoff meetings, implement and manage the PA program to reimburse eligible applicants for designated categories of work. 4260/4272)
- **6c** Facilitate long-term recovery efforts for disaster survivors and communities. (4266/4269/4272)
- 8 Coordinate External Affairs efforts in order to provide timely, relative, joint messaging to elected officials, our partners, and the public. (4266/4269/4272)
- **12** Develop an incident Strategic Management Plan based on future program projections. (4266/4269/4272)
- **4a** Deliver alternative interim housing solutions to survivors not able to return
  - their pre-disaster homes. (4266/4272)

#### **Hazard Mitigation Statewide**

### **COMMON OPERATING PICTURE**

FEMA-4269-DR-TX FEMA-4272-DR-TX

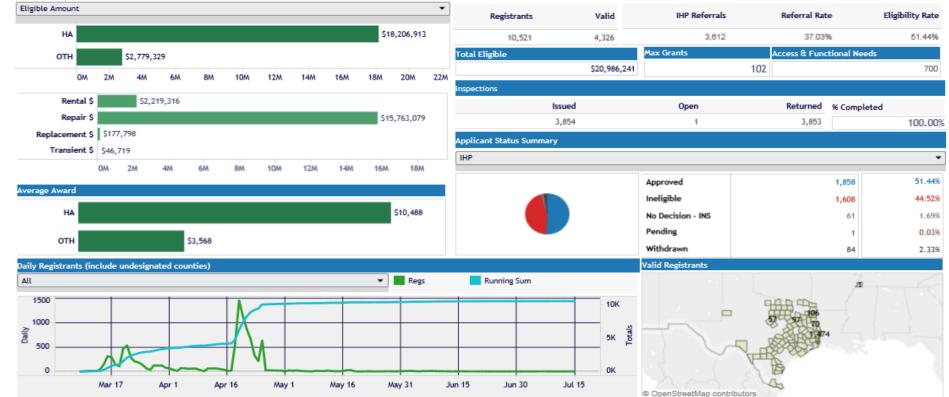
Summary

FEMA-4266-DR-TX

Declared: 03/19/16 Incident Period: 03/07-29/16
Declared: 04/25/16 Incident Period: 04/17-30/16
Declared: 06/11/16 Incident Period: 05/22-06/24/16

Day 151 Day 104

### INDIVIDUAL ASSISTANCE – FEMA-4266-DR-TX (CURRENT AS OF COB 09/21/2016) Applicants



### **COMMON OPERATING PICTURE**

FEMA-4269-DR-TX FEMA-4272-DR-TX

Summary

FEMA-4266-DR-TX

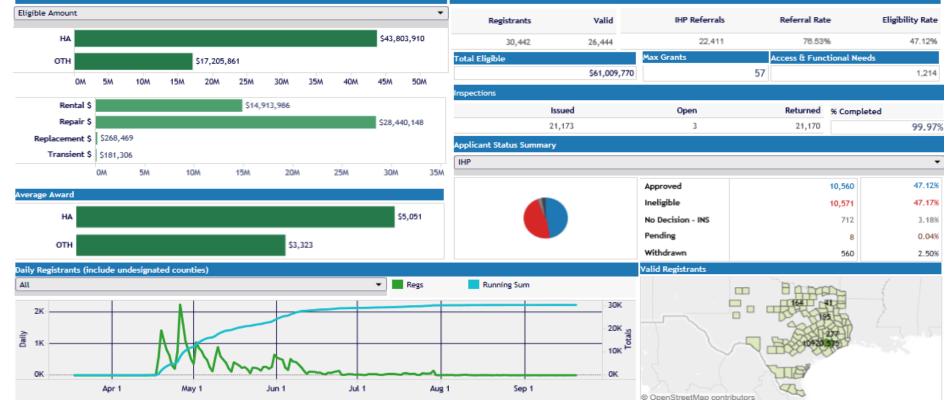
Declared: 03/19/16 Incident Period: 03/07-29/16
Declared: 04/25/16 Incident Period: 04/17-30/16

Day 151 Day 104 3 09/21/2016)

P Referrals Referral Rate Eligibility Rate
22,411 78.53% 47.12%

### INDIVIDUAL ASSISTANCE – FEMA-4269-DR-TX (CURRENT AS OF COB 09/21/2016) Applicants

Declared: 06/11/16 Incident Period: 05/22-06/24/16



**Day 151** 

**Day 104** 

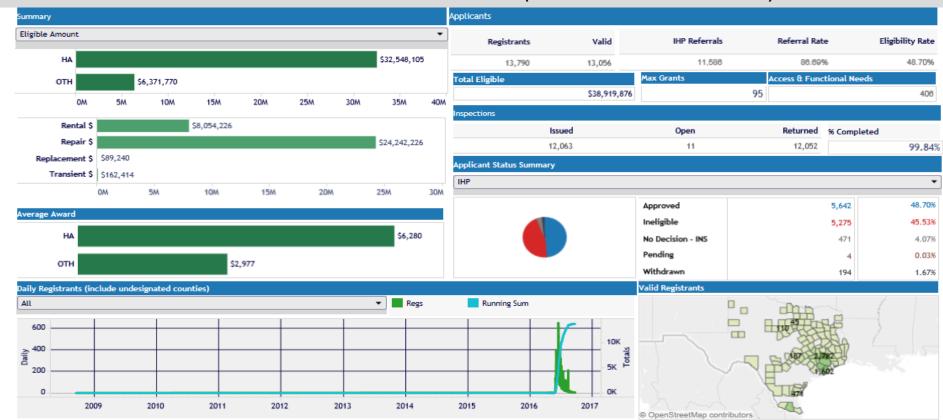
**COMMON OPERATING PICTURE** FEMA-4266-DR-TX

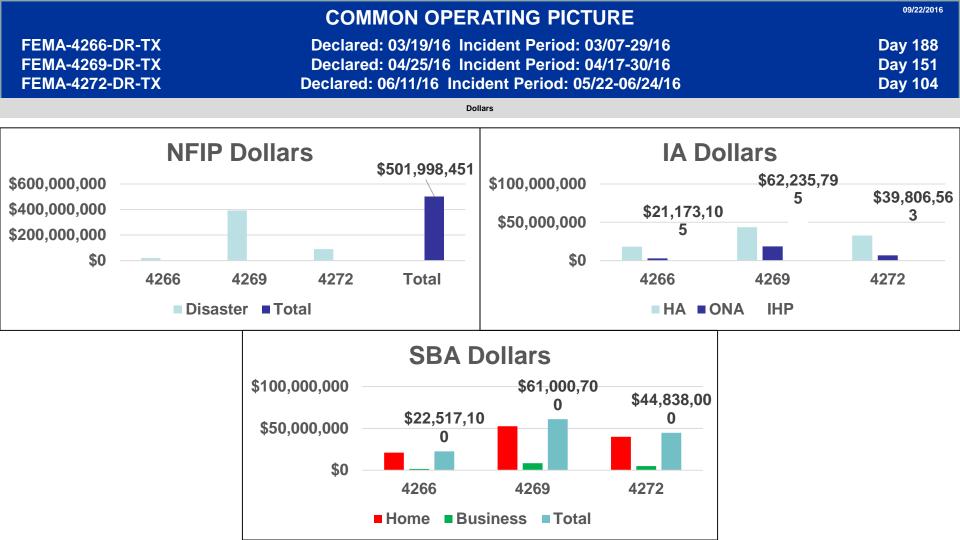
FEMA-4269-DR-TX FEMA-4272-DR-TX

Declared: 03/19/16 Incident Period: 03/07-29/16 Declared: 04/25/16 Incident Period: 04/17-30/16

INDIVIDUAL ASSISTANCE - FEMA-4272-DR-TX (CURRENT AS OF COB 09/21/2016)

Declared: 06/11/16 Incident Period: 05/22-06/24/16







09/22/2016

**Day 188** 

**Day 151** 

**Day 104** 

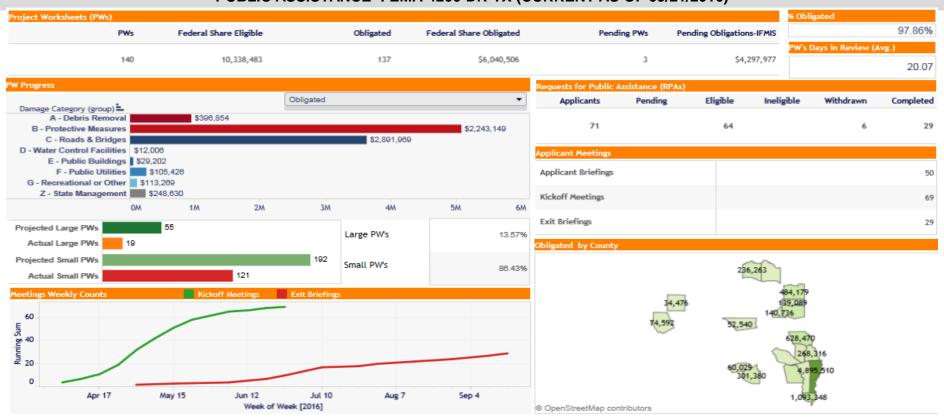
Declared: 03/19/16 Incident Period: 03/07-29/16

FEMA-4266-DR-TX

FEMA-4269-DR-TX FEMA-4272-DR-TX Declared: 04/25/16 Incident Period: 04/17-30/16

PUBLIC ASSISTANCE FEMA-4266-DR-TX (CURRENT AS OF 09/21/2016)

Declared: 06/11/16 Incident Period: 05/22-06/24/16



**Day 151** 

**Day 104** 

**COMMON OPERATING PICTURE** 

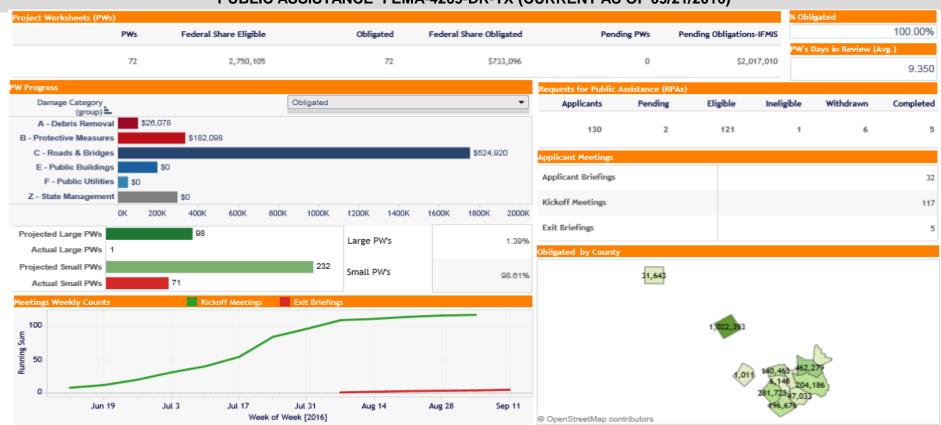
Declared: 03/19/16 Incident Period: 03/07-29/16

FEMA-4266-DR-TX

FEMA-4269-DR-TX FEMA-4272-DR-TX

Declared: 04/25/16 Incident Period: 04/17-30/16 Declared: 06/11/16 Incident Period: 05/22-06/24/16

PUBLIC ASSISTANCE FEMA-4269-DR-TX (CURRENT AS OF 09/21/2016)



**Day 188 Day 151** 

**Day 104** 

09/22/2016

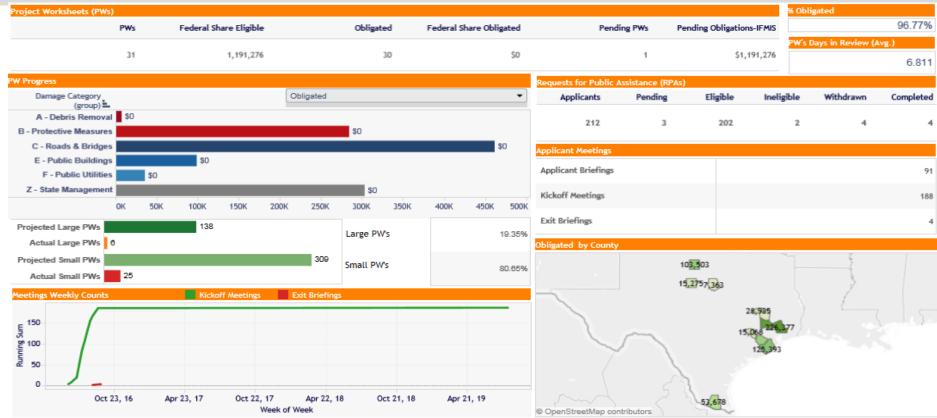
FEMA-4266-DR-TX Declared: 03/19/16 Incident Period: 03/07-29/16 FEMA-4269-DR-TX

FEMA-4272-DR-TX

Declared: 04/25/16 Incident Period: 04/17-30/16

Declared: 06/11/16 Incident Period: 05/22-06/24/16

### PUBLIC ASSISTANCE FEMA-4272-DR-TX (CURRENT AS OF 09/21/2016)



### **COMMON OPERATING PICTURE**

Dec

FEMA-4266-DR-TX

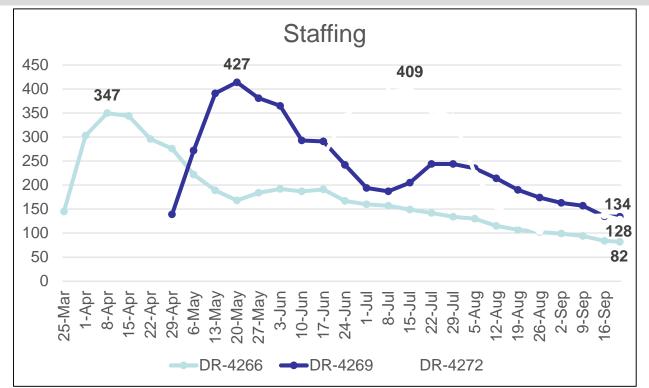
FEMA-4269-DR-TX FEMA-4272-DR-TX Declared: 03/19/16 Incident Period: 03/07-29/16 Declared: 04/25/16 Incident Period: 04/17-30/16

Declared: 06/11/16 Incident Period: 05/22-06/24/16

Day 151 Day 104

**Day 188** 

### STAFFING (CURRENT AS OF 09/19/2016)

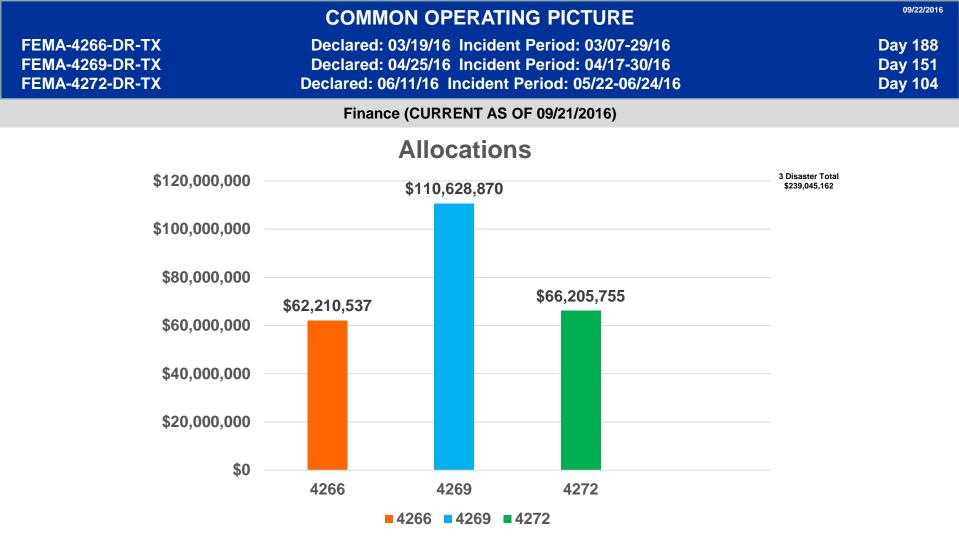


#### Peak/Current Staffing

FEMA-4266-DR-TX Peak - 347 (04/08/2016) Current - 82

FEMA-4269-DR-TX Peak – 427 (05/19/2016) Current – 134

FEMA-4272-DR-TX Peak – 409 (07/13/2016) Current – 128



		COMMON OPERATING PICTURE	09/22/2016
F	EMA-4266-DR-TX	Declared: 03/19/16 Incident Period: 03/07-29/16	Day 188
F	EMA-4269-DR-TX	Declared: 04/25/16 Incident Period: 04/17-30/16	Day 151
F	EMA-4272-DR-TX	Declared: 06/11/16 Incident Period: 05/22-06/24/16	Day 104
		Best Practices	
•	•	taff across multiple active disasters within the state resulted in decr adre resources; also maintained more cohesion with stakeholders a	
		Challenges	
•	Ability to staff a lar challenge.	ge-scale disaster with qualified, trained staff across cadres continue	es to be a
•	Staff rotations/char	nges continues to be an issue with applicants.	



FEMA's mission is to support our citizens and first responders to ensure that as a nation we work together to build, sustain, and improve our capability to prepare for, protect against, respond to, recover from, and mitigate all hazards.